#### STRATEGIC FORECASTING AND PLANNING THAT CITY PLANNERS CAN DO THEMSELVES

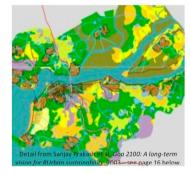
Examples of simple but powerful visual techniques for specifying urban outcomes in growing metropolitan regions

Jeremy Dawkins University of Technology Sydney

# Livable cities in a rapidly urbanizing world

Urban Planning Advisory Team (UPAT) of the International Society of City and Regional Planners (ISOCARP) For the **Philips Center of Health and Well-being** Singapore July 25-31, 2010





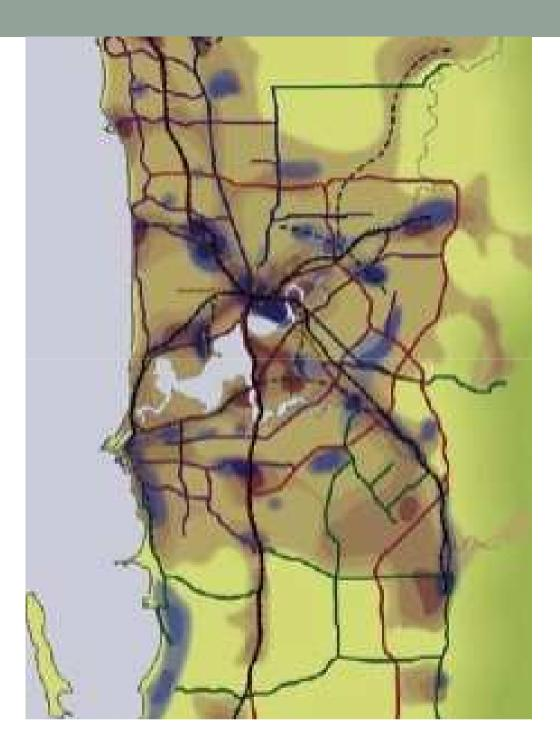
#### Contents

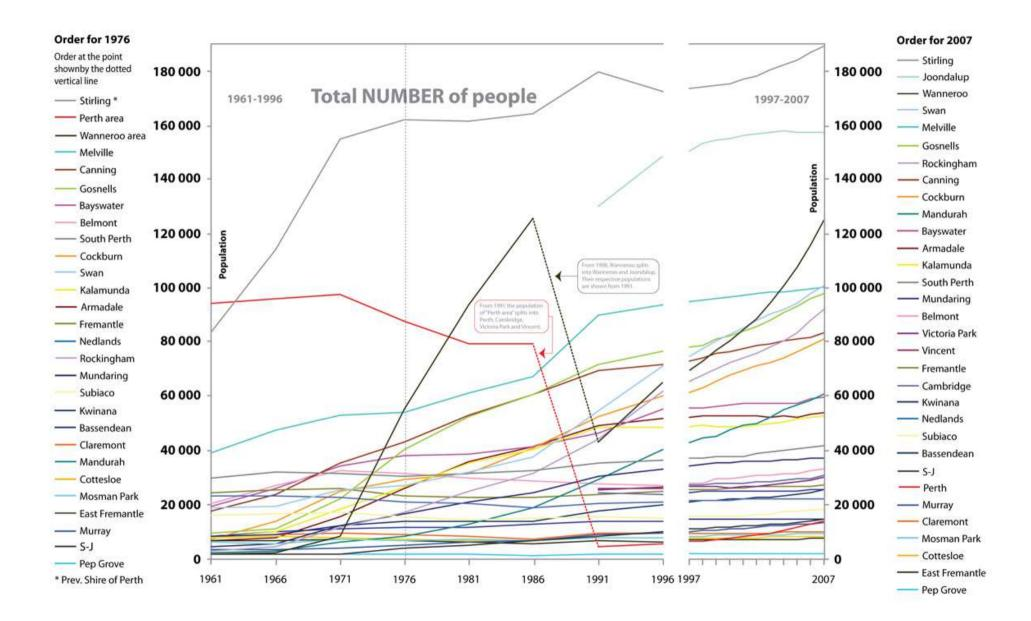
Philips Center for Health and Well-Being	g 2
Introduction	3
Learning from an urban world 4	-11
The challenge of rapid urbanization	12
The scale of rapidly urbanizing regions	14
Practical pathways to livability	17
Ten practical solutions	18
Land allocation	20
Resources 22	-26
About ISOCARP	27

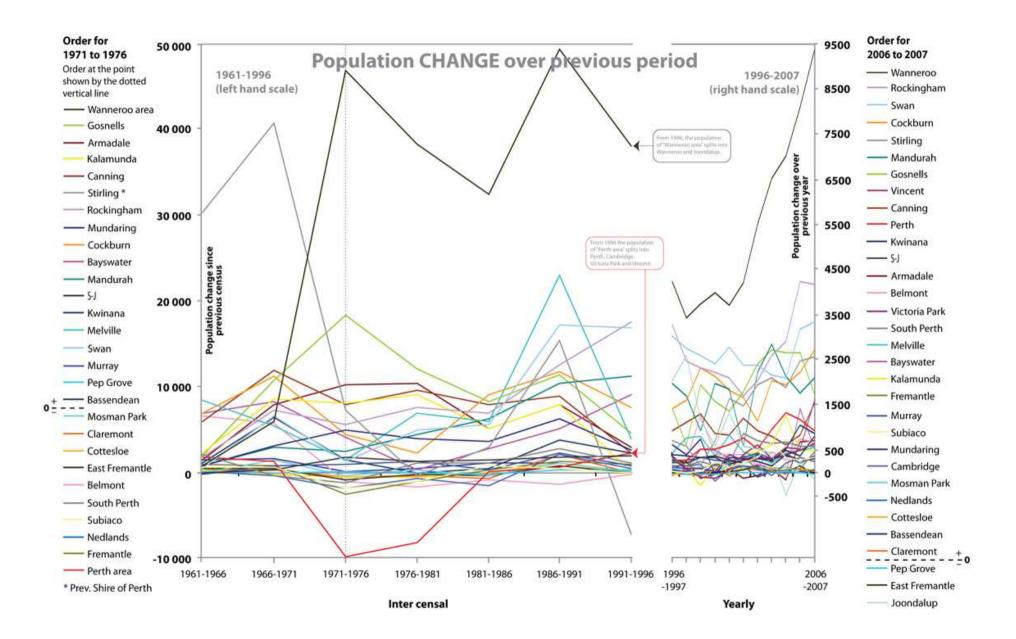
## www.isocarp.org

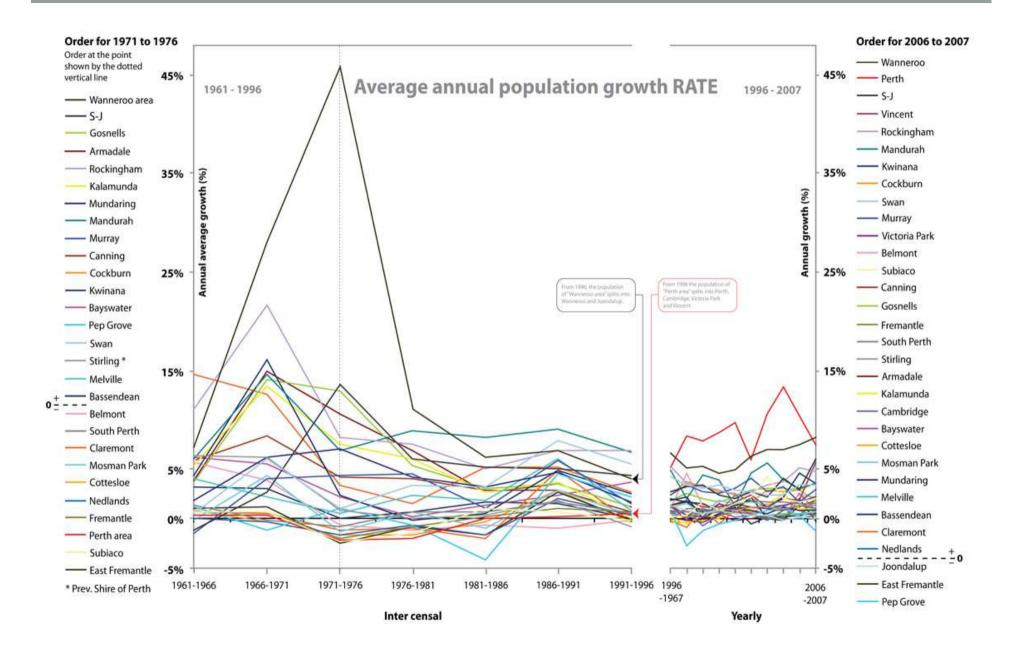
dawkins@isocarp.org

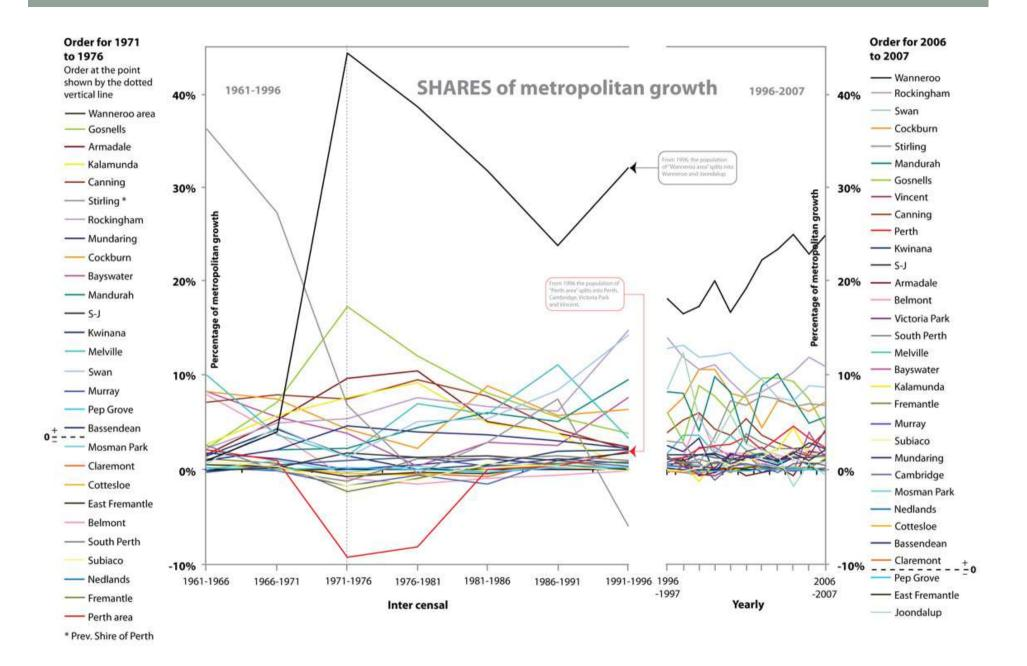


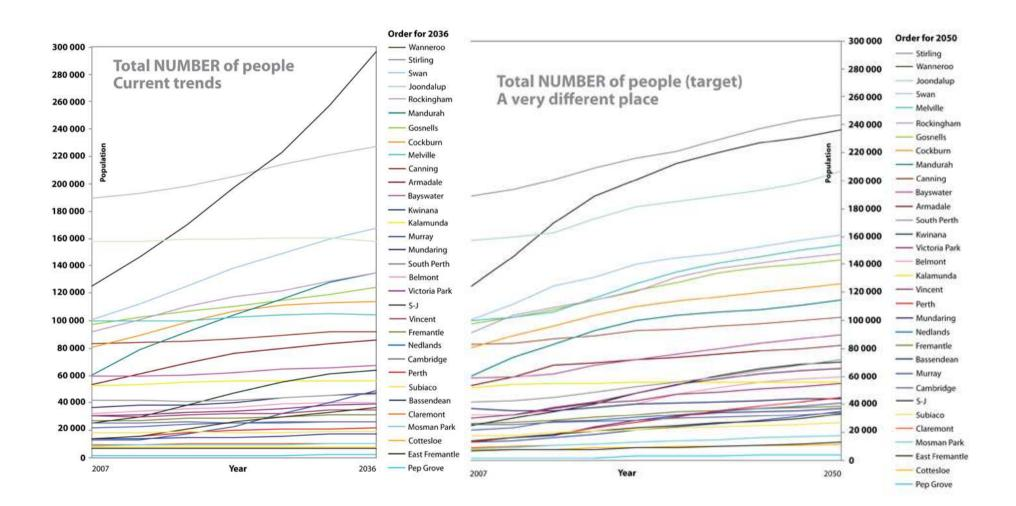




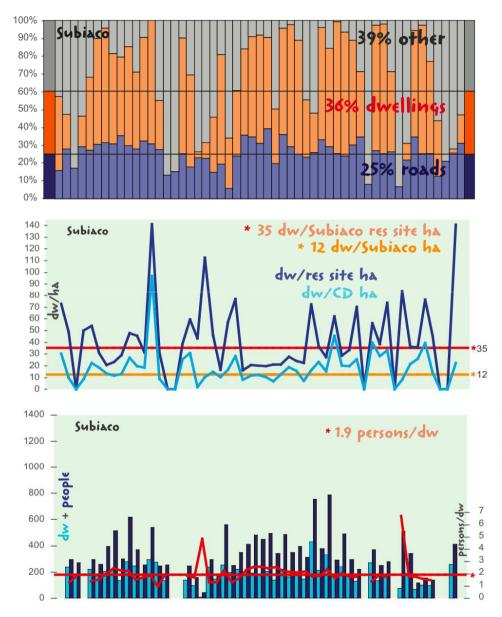


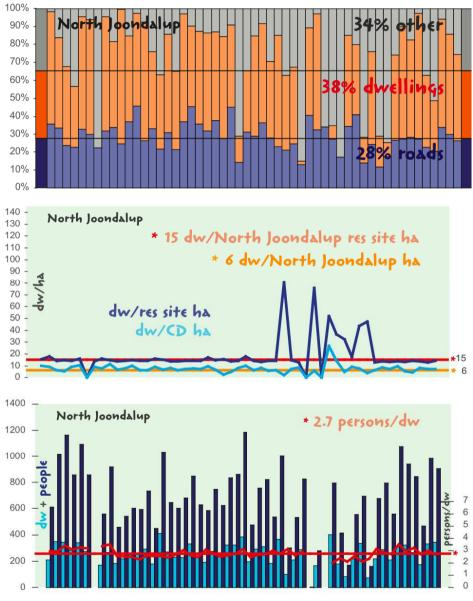




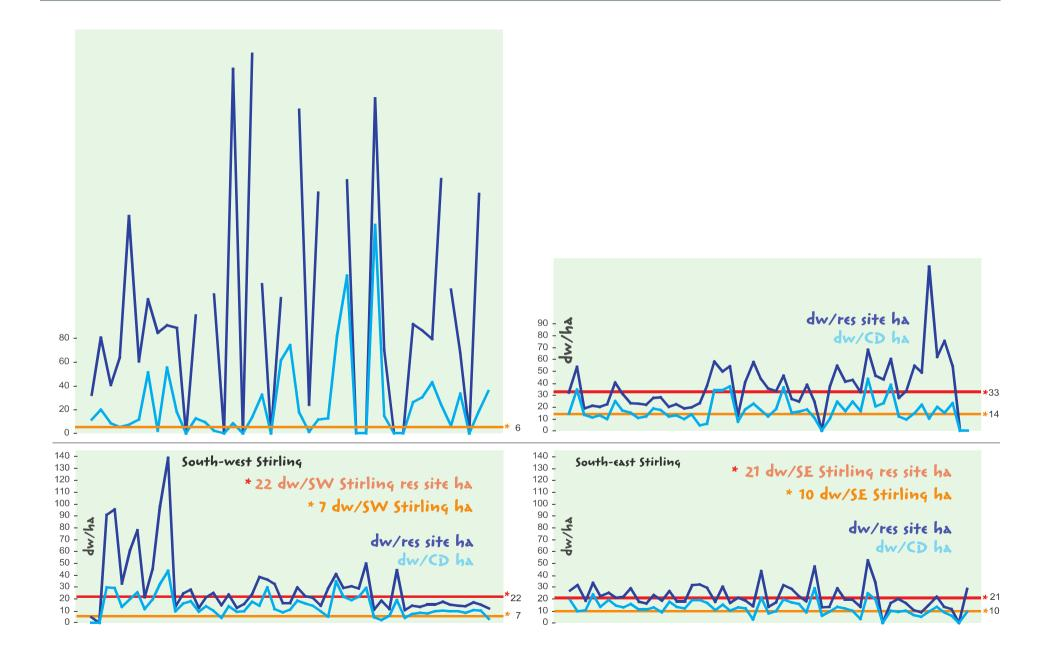












'operational graphs'
 'operational charts'
 'operational maps'
live tools for shaping and testing policy

Introducing planners to complexity, fuzziness, dynamism

#### **Enabling conversations**

between policy makers and politicians between planners and communities

## www.isocarp.org

dawkins@isocarp.org