

Opportunities for Sustainable Development of Suburban Rural Areas on Example of Karabiha Rural Settlement

Anastasia A. Dubova

senior expert Department for Monitoring and Planning of Spatial Development Committee for Spatial Development

May 23 2013





- Challenges for suburban rural areas
- Rural areas in Yaroslavl region
- Karabiha rural settlement
- •Opportunities for development of rural areas



Challenges for Suburban Rural Areas

- Privatization and allocation of the land
- •Urban sprawl process
- Spreading infrastructure and resources
- Consuming of agriculture land for residential and industrial development
- Environmental degradation



Yaroslavl Region

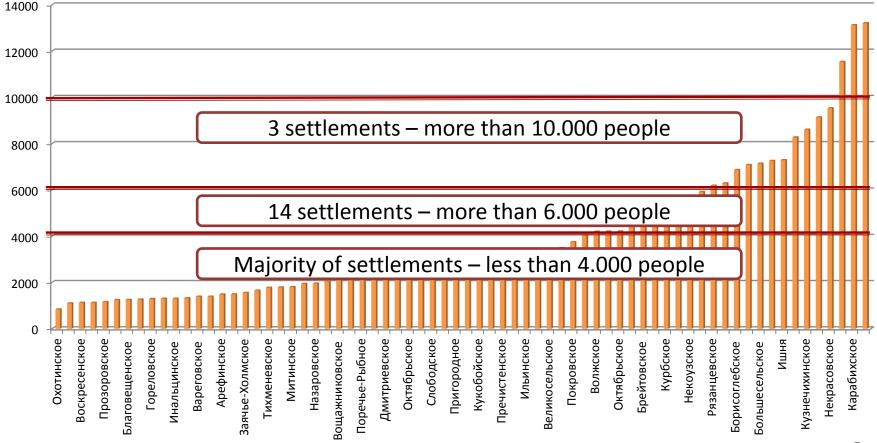
The Yaroslavl Region is located in the European part of Russia in about 260 km. to the north-east from Moscow



- Total area 36.400 square km
- Population 1.27 million people
- Administrative center Yaroslavl
- Urban population 80%

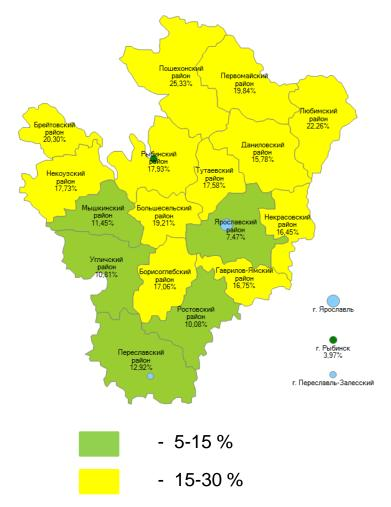








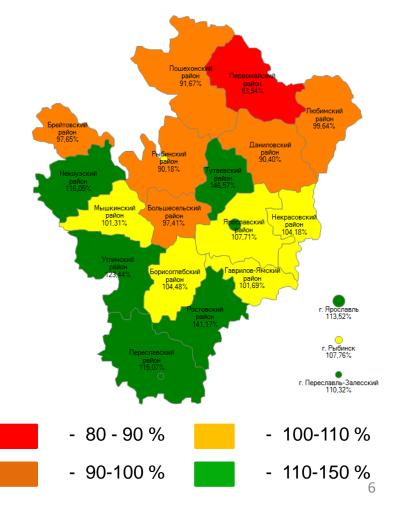
amount of subsidies in the budgets



Rural Areas

Fiscal capacity

growth in rate of fiscal revenue



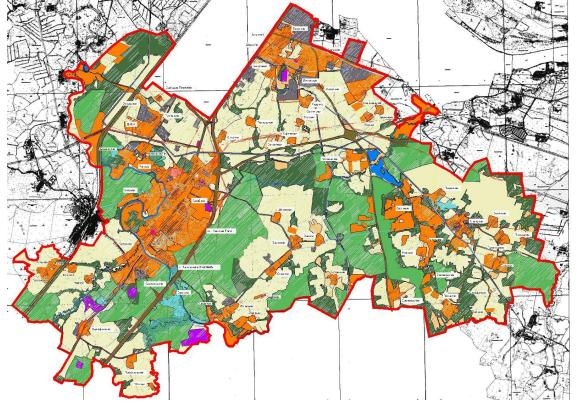


Karabiha Rural Settlement

The Karabiha rural settlement is located to the south of Yaroslavl



- Total area 217 square km
- Population 13.350 people
- Administrative center Karabiha village
- 62 villages 1 township





Karabiha Rural Settlement

Advantages

- Population grow
- Higher fiscal capacity
- No subsidies from another budgets



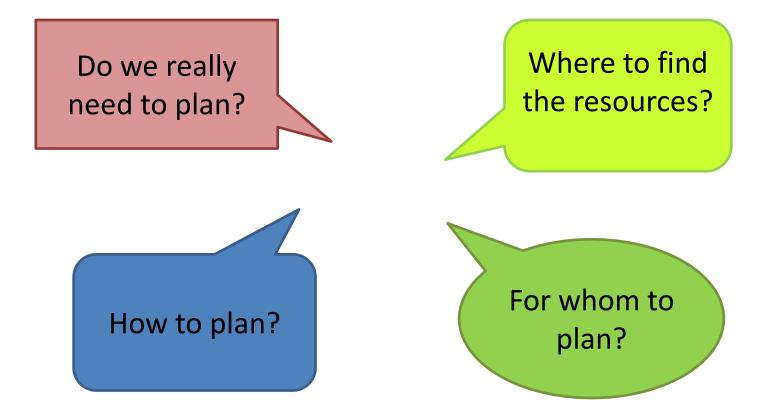
Karabiha Rural Settlement

Multifunctional area

Komats	su plant Velikaj	"Podolino sky cente		
Do	Iphinarium	Nekrasov's	Nekrasov's museum	
"Izgib" sky center	Novosyolki industrial par	"Karab	oiha"	
		"Zabava"		
Kotorosl	Krasnye Tkachi textile factory	Talito	а	



Frequently Asked Questions





Outlines for development

- Investor-oriented
- Tourist-oriented
- Resident-oriented



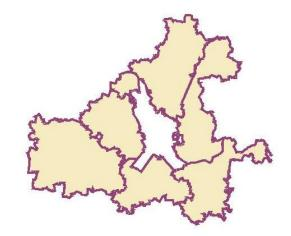
Rural Areas

System of Municipal Management

Municipal Settlements







Issues of local importance



Issues of Local Importance

Credentials

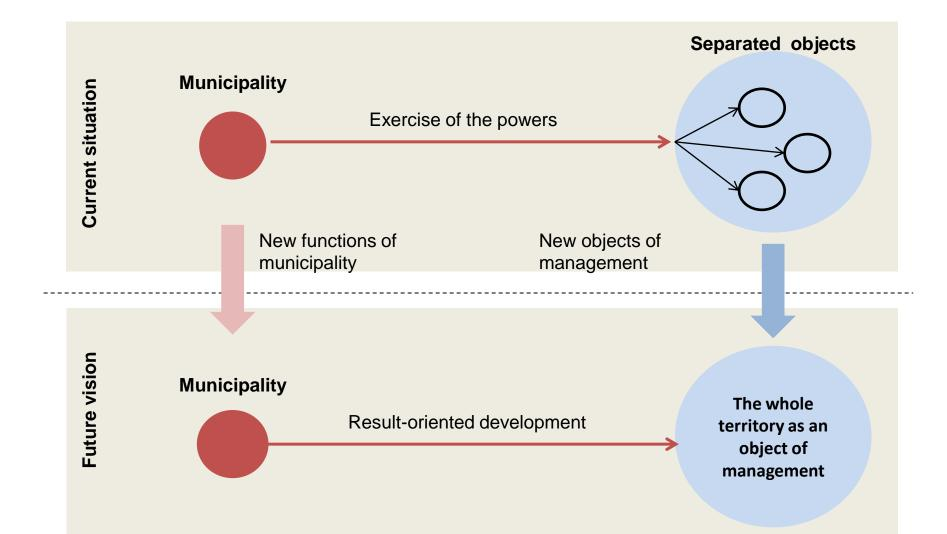
- Maintenance of common infrastructure (municipal roads, water supply, sewage systems, gas, electricity, garbage disposal, etc.)
- Providing and repairing of municipal housing for needy
- Public services (culture, sport, education, healthcare, public transport, etc.)
- Protection of nature, cultural heritage sites, landscaping
- Development of zoning and planning documentation
- Disposal of municipal land

Development for whole territory or exercise of the powers?



Improving of Management

Development or exercise of the powers?





Documents, Related to Planning

Municipal credentials

- Strategic documents or future vision
- Programs of socio-economic development
- Local planning standards
- Local standards of allocation of land, providing housing
- Planning documentations (General plan of settlement, Territorial planning scheme of municipal district)
- Zoning documentations (Land use and development plan)
- Projects of detailed planning, etc



Strategic Documents of Yaroslavl Region

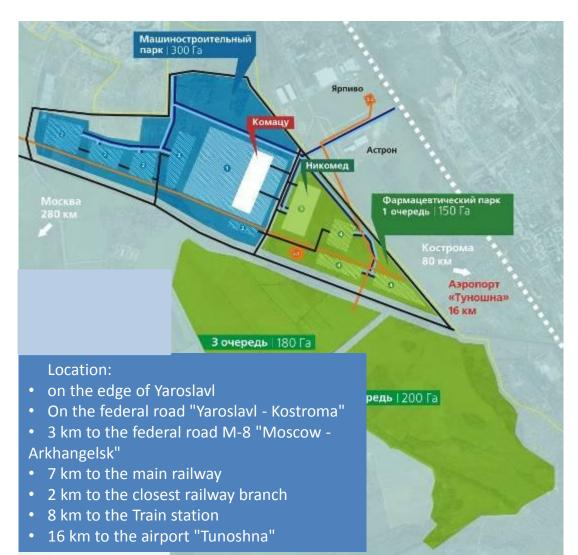
Concept of socio-economic development of Yaroslavl region to 2025

- Integration planning documentation in decision making process
- Agglomeration planning and concentration of resources
- Optimization of municipalities



Industrial Park "Novosyolki"

Government of Yaroslavl Region



Greenfield

- Area more than 450 hectares with prospects of expansion by 2nd and 3rd stage
- Available infrastructure: gas, water supply and sewage system, electricity, communications
- Potential plant can be located next to the existing manufactures (Komatsu, Astron Buildings, Nycomed, Baltic)
- Possibility to locate production plot inside a sanitary zone from 50 to 300 meters
- Supported development of infrastructure for new investors

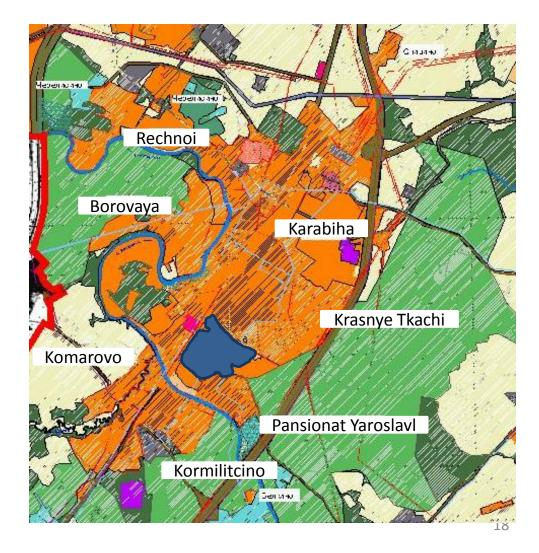


Project of integrated development

Government of Yaroslavl Region

Krasnie Trachi

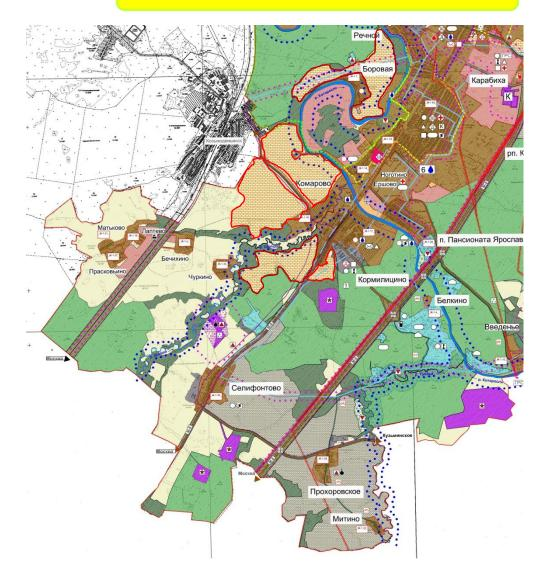
- 42 ha vacant plot for low-rise affordable housing
- Project of detailed planning are already developed
- Project included nursery school, shopping centre and sport facilities
- 30 minutes to Yaroslavl
 by public transport





Reservation of land for further development

Government of Yaroslavl Region



 vacant plots for housing or production

30 minutes to Yaroslavl
 by public transport





 Improving quality of life due to optimization territorial development

 Creation system of planning documentation based on clear vision of development

Integration planning documentation in decision making process

Implementation of the plans



Thank you for attention!

Anastasia Dubova

contacts: <u>dubova88@mail.ru</u> +7 015 001 20 22

+7-915-991-30-32