Street Works



webgis**lab**



Bad Maintenance of Streets

Street Works


A badly executed Public Work (street/asphalt) costs more than € 120 per m².



Traffic Jams caused by uncoordinated public works and temporary occupations



Too much paper and burocracy Many offices to visit



Spend better and recover funds to improve the city

Street Works



An Italian City Council of 400.000 inhabitants could spend more then 6 millions euro per year of refunding

Street Works Actors

Street Works



Real time information for

Law Enforcement
Ambulances
Fire Brigades
Civil Defence

Border City, Countyand Laendern

Real Time information minimizes problems

Street Works

Real Time Information of Public Works in progress

Avoid public works and temporary occupation overlapping and interference

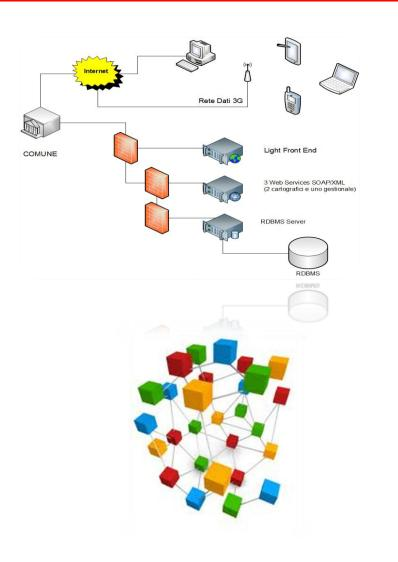
Communicate alternative routes to cars



Uses all map data of the City Council with no replication (Esri, MapInfo, Integraph, Autodesk etc.)

Modular approach: it is possible to start with some functions and borough of the City (pilot)

It is integrated with other software



Shared platform for city management

Street Works

Synchronised Map and Authorisations, no need of manual map updating

User friendly interface, every actor inserts his own data directly in the shared platform

Documentation (i.e. digging authorisations) avalaible to all authenticated users



What the City Council does

Street Works

Validation and coordination of all inserted requests to avoid interferences and overlaps

Target

Have a better city management and quality of life



Street Works

User requirements to present request

Internet connection

Digital **S**ignature

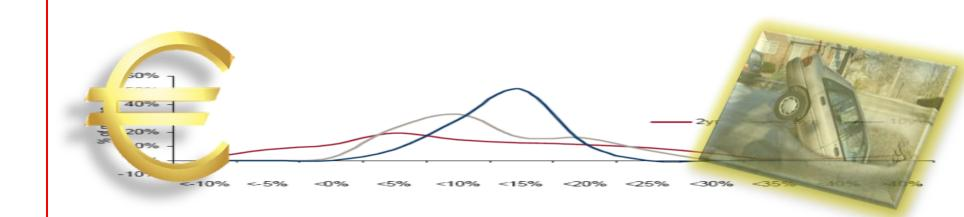
Target

Paperless complete procedure



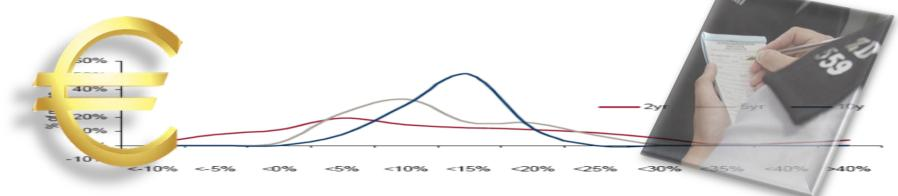
Expected results

Description	Income/Savings
Increased number of authorizations	From +15% to +26%
Occupation taxes	From +18% to +42%
Paper warehouse	From -93% to -100%
Potholes	From -30% to -57 %
Useless street resurfacings	From -22% to -35%



Expected Results

Description	Income/Savings
Fines for irregular application of authorization	+ 200%
Time dedicated to front office activities	-93%
Time dedicated to assistance	-88%
Data entry activity	-96%
Quality of territorial control	+ 400%



With this new organization model it is possible to

Street Works

Increase local taxes

Have a city planning

Decrease time to obtain a permit

Have a better service

Better political image





And also...

Longer streets life

Better quality of public works, scaffoldings etc.

Reduce mobility impact and traffic jams



Real Time communication in all City Council departments and external actors (multiutility)

Comunicate to law enforcements and services (ambulances, fire brigades, civil defence etc.)



Italian City Councils

















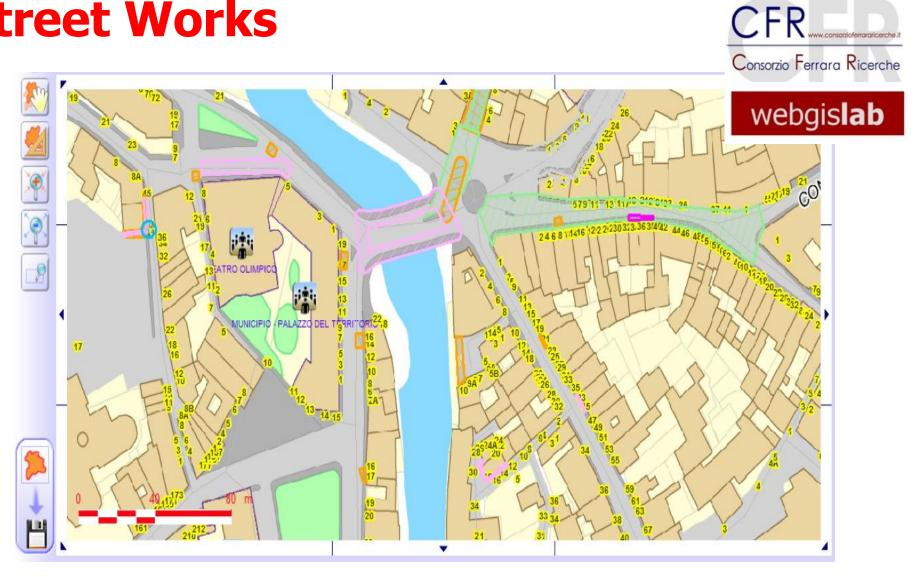








Street Works



www.webgislab.org